

Gladstone Saiki Photographic Exchange

30 July - 31 August 2013

Official launch by Cr Gail Sellers Mayor Gladstone Region 5:30pm Tuesday 30 July 2013

Gladstone Regional Art Gallery & Museum Cnr Goondoon & Bramston Sts, Gladstone Queensland P: (07) 4976 6766 F: 4972 9097 E: gragm@gladstonerc.qld.gov.au http://gallerymuseum.gladstonerc.qld.gov.au



An initiative of the Gladstone Saiki Sister City Advisory Committee, presented by the Gladstone Regional Council and supported by Queensland Alumina Limited



Gayle Black What is this?

This is a scene that first appeared in our region only in recent times. During Autumn last year, following the heavy summer rain falls, many local places took on a very different look and this is one that I found soothing and peaceful. What is this? It's water flowing gently down the spillway of Awoonga Dam creating a pretty white lace curtain with scattered shades of green in the background - so relaxing to both watch and listen to.



Michael Blacklock My Sisters Chicken

My sister Taylah loves her chicken, it is her best friend. It's name is cuddles and she loves to snuggle up on the Sofa or on Taylah's bed with her. Cuddles is no ordinary Chicken.



Holly Clow

Boyne kids Clean up

Each year, the students of Boyne Island State School roll up their sleeves and get their hands dirty to assist in the school's Clean Up Australia Day efforts. It is always wonderful to see such an enthusiastic bunch of students getting involved in such a worthwhile event. With the recent flooding in our local area, there was plenty of rubbish to be found along the banks of our beautiful Boyne River. Volunteers braved hot, humid conditions and plagues of mosquitoes to do their part in making our community a better place to live! I am very proud of each and every one of them and can rest assure that the future of our environment is safe in the hands of our younger generation.



Ruth Crosson

Entertainers

Stilt walkers entertain crowds at Ecofest in Tondoon Botanic Gardens.



Marguerita Dobrinin

A Big Sky It is quite common in our area to see what I call a 'big sky'. This example occurred as rain clouds approached the Gladstone Marina whilst I was taking photos and I was struck by the impressive display overhead.



Bev Duver Road Closed

Flood waters on the road to Boynedale.



Brian Farber

Botanic to Bridge Each year, Gladstone coprorations sponsor the Botanic to Bridge event. Participants can walk or run 8km from the Botanic Gardens or a shorter course of 3km to the harbour marina. In 2012 participants were issued with blue T-shirts but could wear their own colours or costumes. Some of the 4000 plus participants are shown in this photo walking up Goondoon Street in the city centre.



Lidia Godijn

Wu Tao on the Tannum Sands Esplanade On Thursday mornings a group of women practice a form of dance exercise called Wu Tao on the Esplanade near Wild Cattle Creek, Tannum Sands. This is followed by a session



Julia Hortin

Yellow On Black Image capturing some of the diversity of Gladstone industry in 2013 including coal ready for export, piping sections for local infrastructure developments and aggregate trucks.



Tatiana Ilyukhina The Taming of the Rage The photo was captured during the Mount Larcom rodeo.

An initiative of the Gladstone Saiki Sister City Advisory Committee, presented by the Gladstone Regional Council and supported by Queensland Alumina Limited

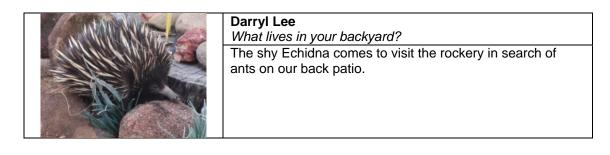


Emily James *Work Hard, Play Hard* After a long day's work there is nothing more exciting than motor cross riding at Benaraby Raceway.

Susan Johnston Sunday at the Beach Sunday morning at Tannum Sands Beach walking with the dogs.

|--|

Kym Kirkpatrick Qld Mud Crab This is lunch Central Queensland Style.
--





Graham McDonald Red Tailed Black Cockatoo Red Tailed Black Cockatoo keeping a close eye on Passerby whilst feeding atop a Casuarina tree at Wyndham Park, Boyne Island.



Natalia Muszkat Kids at play This was taken at the annua

This was taken at the annual Dad's day out that happens at the PCYC. Kids were trying to catch the huge flying shark.

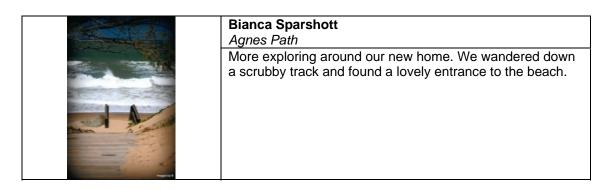
	Kathy O'Brien Ice creams at Grandma and Pa's Place My two Grandsons Matthew (left) and Thomas (right) taking time out to have an icecream at our place.
--	--

	Di Paddick Community Parade Thousands of locals and visitors line the city's street annually to celebrate the official launch of the Gladstone Harbour Festival with the 2012 Rio Tinto Alcan Harbour Gladstone Harbour Festival Street Parade. Around 100 floats took part in the event to the delight of audiences. Gladstone Regional Council joined forces with SUNfest 2012 and Gladstone Festival and Events to present emerging designer Fabio Kleyhans design "Going for Gold"
--	---

Daniel Riley Sun Drenched



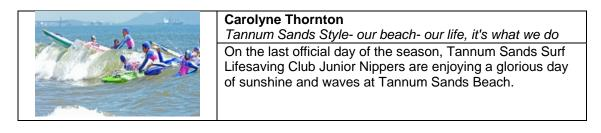
Kim Scrimshaw Blake's first Christmas A very proud great grandma taking Blake for a swim on Christmas day. He's having a wonderful time in the cool water under a typically hot Gladstone summer sky.





Brenda Strong

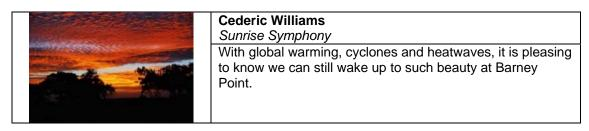
Get your backside trackside Almost once a month Gladstone pulls out the frocks, heels and bowties and get their backside trackside.





Denise Wild

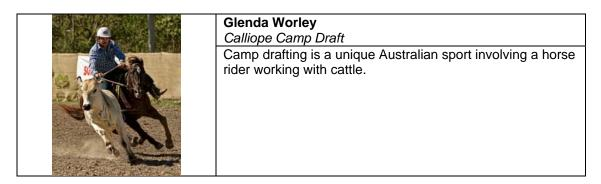
Hula Hooping at Agnes Water International hula hooping day held at Agnes Water with locals and visitors.





Richard Williams

Lake Callemondah in flood The normally serene Lake Callemondah surrounded by walking trails, gave way to flood water during Ex Cyclone Oswald on Australia day. The Gladstone Power Station can be seen amongst the storm clouds in the background.



|--|

	Robeya Catching Bait A young Queenslander is casting his net to catch prawns as bait for fishing. 1770 Qld.
--	--

Intercity Images 2013 Saiki City's 20 Selected Images



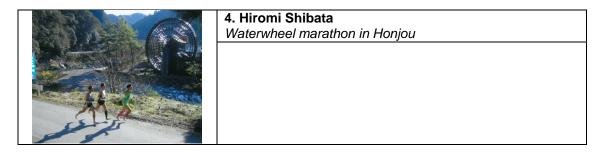
1. Nobuo Inoue Symbol city bird "Mejiro (Japanese white eye)"



2. Nobuo Inoue A festival in spring



3. Yutaka Hidaka Stick dance (Traditional dance)



	5. Yasuhide Kazato Scenery from Shiroyama
allow the surger of the first of	
and the second second	

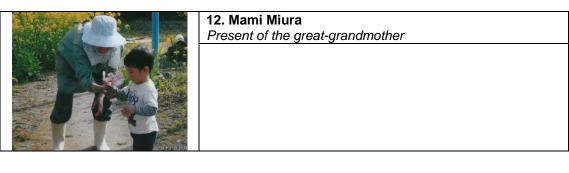
6. Yoshitaka Hashimoto Japanese whitefish fishing	

Of the second se	7. Saori Kiyomatsu	
	Tell me your dreams	
Standard - Land		

	8. Saori Kiyomatsu Japanese Wagyu girls	
	Japanese Wagyu girls	
and the second s		
A STATEMENT		


9. Yoshimasa Kawazu Light truck free market of the Yayoi life street

|--|





1	13. Jitsuo Nonoshita	
	Let's challenge bouldering!	
<i>~</i>		





15. Saigo Takamori Jacarandain Kangaroo Park

16. Fumiyo Todaka Memory of the international exchange

	17. Kiichi Yano Good harvest prayer
The second second	

	18. Kiichi Yano Way back from a school	
a.s. 50		
A COLOR		
and the second particular		
1 1 1 1 1 1 1 1 1 1 1 1 1 1 1 1 1 1 1		

19. Kappa Yasuyoshi Miura

20. Takao Akimoto Icicle

Sister Cities - A Cultural Exchange

The Sister City relationship between Gladstone and Saiki City was established on September 4th, 1996. The Sister City movement is a worldwide concept, which originated in the United States of America shortly after World War II - a period in history, like now, where people wanted to focus on community values and exchanges to encourage international understanding and ultimately world peace.

The principles of furthering communication and exchanges at a person-to-person level through City-to-City affiliations, was adopted by Australia in 1980 when the Australian Sister City Association was founded. Today there are some 200 municipalities across Australia that have over 460 overseas affiliations. ASCA is part of an international effort to encourage understanding and co-operation by promoting communication and exchanges between ordinary citizens from different nationalities and cultures.



The Gladstone Regional Council area is located in Central Queensland, about 550km north of Brisbane.

The Council area encompasses a total land area of about 10,500 square kilometres, including national parks, state forests, coastline, beaches and islands.

Major industries include: an alumina refinery, an aluminium smelter, a power station and port facilities. Rural land is used mainly for cattle grazing, with some grain growing, fodder cropping, timber and tropical fruit production.

Area 10,500km² **Population** 60,316 (as at 2010)

Saiki City, in Oita Prefecture, is located on Japan's southern island of Kyushu, about 780km south-west of Tokyo, and 150km east of Fukuoka City. It is the fifth largest city in the eastern prefecture of Oita, and the centre of the south-east region of Oita. Saiki is pleasantly located on Saiki bay, part of the Bungo Channel that feeds the Inland Sea of Japan (Setonaikai).

Situated on the coastline, Saiki experiences mild weather all year round, due to the influence of the warm currents along the Bungo Channel. Rainfall is most prevalent from June to early July, and the chance of snow is limited.

Major industries include: local produce, cement, ship building, fridges/freezers, pearls, roses, strawberries, dried fish and yellowtail.

 Area
 197 .37km²

 Population
 80,295 (as at 2005)

